

# India Meteorological Department (Ministry of Earth Sciences)

#### **BULLETIN NO. 16 (BOB/07/2022)**

TIME OF ISSUE: 2000 HOURS IST DATED: 24.10.2022

FROM: INDIA METEOROLOGICAL DEPARTMENT (FAX NO. 24643965/24699216/24623220)

TO: CONTROL ROOM, NDM, MINISTRY OF HOME AFFAIRS (FAX.NO. 23093750)

**CONTROL ROOM NDMA (FAX.NO. 26701729)** 

**CABINET SECRETARIAT (FAX.NO.23012284, 23018638)** 

PS TO HON'BLE MINISTER FOR S & T AND EARTH SCIENCES (FAX NO.23316745)

SECRETARY, MOES (FAX NO. 24629777)

H.Q. (INTEGRATED DEFENCE STAFF AND CDS) (FAX NO. 23005137/23005147)

**DIRECTOR GENERAL, DOORDARSHAN (23385843)** 

**DIRECTOR GENERAL, AIR (23421105, 23421219)** 

**PIB MOES (FAX NO. 23389042)** 

**UNI (FAX NO. 23355841)** 

D.G. NATIONAL DISASTER RESPONSE FORCE (NDRF) (FAX NO. 26105912, 2436 3260)

**DIRECTOR, PUNCTUALITY, INDIAN RAILWAYS (FAX NO. 23388503)** 

CHIEF SECRETARY, GOVT. WEST BENGAL (FAX NO. 033-22144328)

CHIEF SECRETARY, GOVT. OF ODISHA (FAX NO. 0674 -2536660)

CHIEF SECRETARY, GOVT. OF ASSAM (FAX NO. 0361-2237200)

CHIEF SECRETARY, GOVT. OF MEGHALAYA (FAX NO. 0364-2225978)

CHIEF SECRETARY, GOVT, OF NAGALAND (FAX NO. 0370-2270057)

CHIEF SECRETARY, GOVT. OF MIZORAM (FAX NO. 0389 2322745)

CHIEF SECRETARY, GOVT. OF MANIPUR (FAX NO. NA)

CHIEF SECRETARY, GOVT. OF TRIPURA (FAX NO. 0381-2414013/ 2351122)

CHIED SECRETARY, GOVT. OF ARUNACHAL PRADESH (FAX NO. 0360-2212466, 2215719)

CHIEF SECRETARY, GOVT. OF ANDHRA PRADESH (FAX NO. 0863-2441029, 08645-246600)

# Subject: Cyclonic Storm "SITRANG" (pronounced as "Si-Trang") over North Bay of Bengal (Cyclone Warning for West Bengal coast: Orange Message)

The cyclonic storm "SITRANG" pronounced as "Si-Trang" over northwest and adjoining central Bay of Bengal moved north-northeastwards with a speed of 28 kmph during past 06 hours & lay centered at 1730 hours IST of today, the 24<sup>th</sup> October over north Bay of Bengal near latitude 20.7°N and longitude 90.1°E, about 230 km east-southeast of Sagar Island and 230 km south of Barisal (Bangladesh).

It is very likely to continue to move north-northeastwards and it is likely to cross Bangladesh coast between Tinkona Island and Sandwip close to Barisal during midnight of today and early hours of tomorrow, the 25<sup>th</sup> October, 2022.

### Forecast track and intensity are given below:

Date/Time(IST)	Position (Lat. <sup>0</sup> N/ long. <sup>0</sup> E)	Maximum sustained surface wind speed (Kmph)	Category of cyclonic disturbance
24.10.22/1730	20.7/90.1	80-90 gusting to 100	Cyclonic Storm
24.10.22/2330	22.0/90.5	80-90 gusting to 100	Cyclonic Storm
25.10.22/0530	23.3/91.0	50-60 gusting to 70	Deep Depression
25.10.22/1130	24.6/91.6	45-55 gusting to 65	Depression
25.10.22/1730	25.9/92.5	25-35 gusting to 45	Low Pressure Area

#### Warnings:

## (i) Rainfall (warning graphics enclosed)

**West Bengal:** Light to moderate rainfall at most places with isolated **heavy rainfall** is likely over coastal districts of West Bengal (South & North Parganas) during next 06 hours and decrease in intensity thereafter.

#### Northeastern States:

Light to moderate rainfall at most places with **heavy to very heavy rainfall** at isolated places is likely over North Assam, Arunachal Pradesh, Nagaland & Manipur; **heavy to Extremely heavy rainfall** likely over South Assam, Meghalaya, Mizoram, & Tripura on 24<sup>th</sup> October.

Light to moderate rainfall at most places with isolated **heavy to very heavy rainfall** is likely over Arunachal Pradesh, Assam, Meghalaya, Mizoram, & Tripura on 25<sup>th</sup> and isolated **heavy rainfall** is likely over Arunachal Pradesh, northeast Assam and Nagaland on 26<sup>th</sup> October.

#### (ii) Wind warning:

Gale wind speed reaching 80-90 kmph gusting to 100 kmph prevailing over north Bay of Bengal and along and off Bangladesh coast. It would continue over the same region during next 6 hours and gradually decrease thereafter becoming 40-50 kmph gusting to 60 kmph by forenoon of 25<sup>th</sup> October.

Squally wind speed reaching 50-60 kmph gusting to 70 kmph is prevailing along & off West Bengal coast and 40-50 kmph gusting to 50 kmph along & off north Odisha coast. It would continue over the same region during next 6 hours and gradually decrease thereafter becoming 30-40 kmph gusting to 50 kmph by forenoon of 25<sup>th</sup> October.

Squally wind speed reaching 40-50 kmph gusting to 60 kmph is likely over Mizoram & Tripura from tonight. It would increase gradually becoming wind speed reaching 50-60 kmph gusting to 70 kmph over Tripura and 45-55 kmph gusting to 65 kmph is likely over Mizoram, south Assam and adjoining east Meghalaya & Manipur during early hours to afternoon of 25<sup>th</sup> October and decrease thereafter gradually.

#### (iii) Sea condition

**High** Sea conditions are prevailing over North Bay of Bengal and along and off Bangladesh coast. It would continue during next 06 hours over the same region and improve gradually thereafter becoming rough to very rough for subsequent 12 hours. **Rough to very rough** Sea conditions likely to prevailing along & off Odisha-West Bengal coasts during next 12 hours and improve gradually thereafter.

### (iv) Storm Surge Warning (warning graphics enclosed)

- (I) Tidal wave of about 2.0 m height above astronomical tide is likely to inundate low lying areas of Bangladesh coast during next 06 hours and gradually decrease thereafter.
- (ii) Tidal wave of about 0.5 to 1.0 m height above astronomical tide is likely to inundate low lying areas of West Bengal (North & South 24 Parganas) and gradually decrease thereafter.

#### (v) Fishermen Warning (warning graphics enclosed)

Fishermen are advised not to venture into central Bay of Bengal on 24<sup>th</sup>, north & adjoining central Bay of Bengal on 24<sup>th</sup> and 25<sup>th</sup> October, 2022.

Fishermen are advised not to venture into Sea along and off Odisha, West Bengal & Bangladesh coasts during 24<sup>th</sup> to 25<sup>th</sup> October.

# (vi) Damage expected over coastal districts of West Bengal (South and North 24 Parganas including Sundarbans)

- Damage to thatched huts.
- > Damage to power and communication lines due to breaking of branches.
- Major damage to Kutcha and minor damage to Pucca roads.
- Damage to paddy crops, banana, papaya trees and orchards.
- > Sea water inundation in low lying areas after erosion of Kutcha embankments
- Adverse impact on flora & fauna and animal lives of Sundarbans.

#### (vii) Damage expected over Tripura, Mizoram, Meghalaya, Manipur and South Assam

- Damage to standing crops including agricultural and horticultural crops due to heavy rain and squally winds
- Breaking of tree branches and uprooting of small tress like drumsticks, banana and papaya trees
- > Inundation/localized flooding in low lying areas due to heavy rains
- Localized landslides/ mudslides/ mud slips/ mud sink possibility due to heavy rain
- Traffic may be disrupted due to poor visibility in association with heavy rain
- Vulnerable structures like hoardings, tents and display boards may be damaged

# (viii) Action suggested for West Bengal

- Total suspension of fishing operations till 25<sup>th</sup> forenoon.
- People to remain in safe places during next 06 hours.

#### (ix) Action suggested for Tripura, Mizoram, Meghalaya, Manipur and South Assam

- > People are advised to be cautious while going outside
- Regulate traffic
- People should not move nearby to vulnerable structures

### (x) Advisory for On-shore and Off-shore Installations

Regulation/Suspension of off-shore activities over central and North Bay of Bengal and along & off Odisha and West Bengal coasts till 25<sup>th</sup> October morning.

The system is under continuous surveillance and the next message will be issued at 2330 hours IST of today, the 24<sup>th</sup> October, 2022.

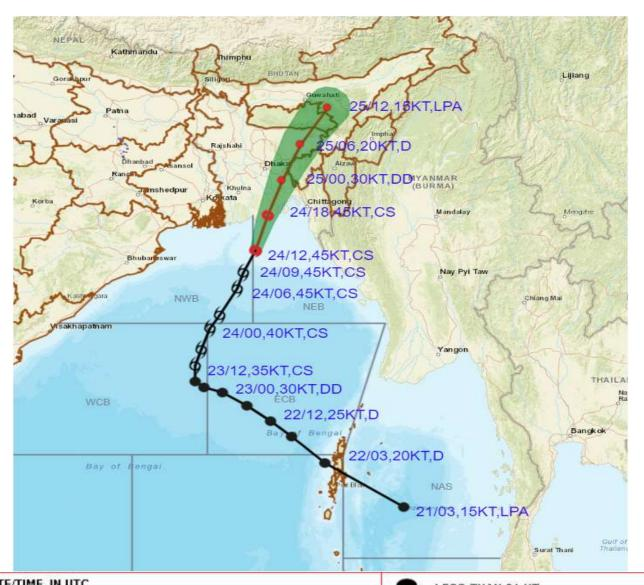
(AK Das) Scientist- E, Cyclone Warning Division, New Delhi

Copy to: ACWC Kolkata/ ACWC Chennai/ CWC Bhubaneswar/CWCVisakhapatnam/MO Port Blair

LEGEND: Heavy Rainfall: 64.5 to 115.5mm, Very Heavy Rainfall: 115.6 to 204.4mm Most Places: more than 76% of total stations, Isolated Places: Less than 25% of total



OBSERVED AND FORECAST TRACK ALONGWITH CONE OF UNCERTAINTY OF CYCLONIC STORM SITRANG OVER NORTH BAY OF BENGAL BASED ON 1200 UTC OF 24<sup>th</sup> OCTOBER, 2022



DATE/TIME IN UTC IST=UTC + 0530

L: LOW PRESSURE AREA

WML: WELL MARKED LOW PRESSURE AREA

D: DEPRESSION (17-27 KT)

DD: DEEP DEPRESSION (28-33 KT) CS: CYCLONIC STORM (34-47 KT)

SCS: SEVERE CYCLONIC STORM (48-63KT)

VSCS: VERY SEVERE CYCLONIC STORM (64-89 KT)

ESCS: EXTREMELY SEVERE CYCLONIC STORM (90-119 KT)

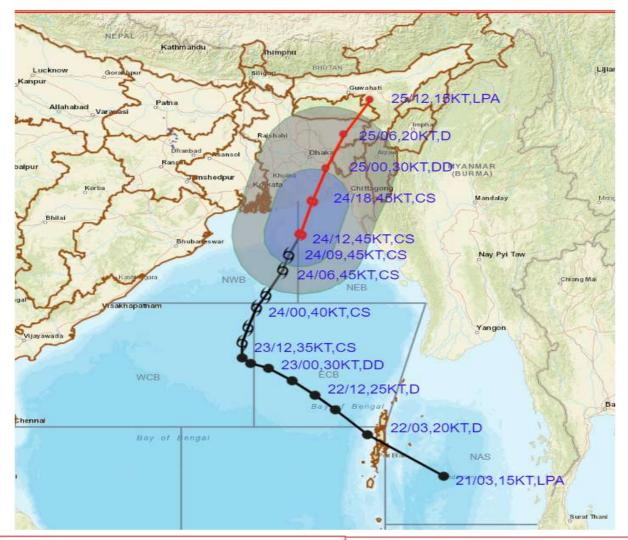
SuCS: SUPER CYCLONIC STORM (≥ 120 KT)



CONE OF UNCERTAINTY



OBSERVED AND FORECAST TRACK ALONGWITH QUADRANT WIND DISTRIBUTION OF CYCLONIC STORM SITRANG OVER NORTH BAY OF BENGAL BASED ON 1200 UTC OF 24<sup>th</sup> OCTOBER, 2022



DATE/TIME IN UTC IST=UTC + 0530

≥ 64 (≥118)

L: LOW PRESSURE AREA

WML: WELL MARKED LOW PRESSURE AREA

D: DEPRESSION (17-27 KT)

DD: DEEP DEPRESSION (28-33 KT) CS: CYCLONIC STORM (34-47 KT)

SCS: SEVERE CYCLONIC STORM (48-63KT)

VSCS: VERY SEVERE CYCLONIC STORM (64-89 KT)

ESCS: EXTREMELY SEVERE CYCLONIC STORM (90-119 KT)

Phenomenal

SuCS: SUPER CYCLONIC STORM (≥20 KT)

LESS THAN 34 KT

6 34.47 KT

OBSERVED TRACK

FORECAST TRACK
CONE OF UNCERTAINTY

AREA OF MAXIMUM SUSTAINED WIND SPEED:

28-33 KT (52-61 KMPH)

34.49 KT (62.91 KMPH) 50.63 KT (92.117 KMPH)

≥ 64 KT (≥118 KMPH)

Total suspension of fishing operations

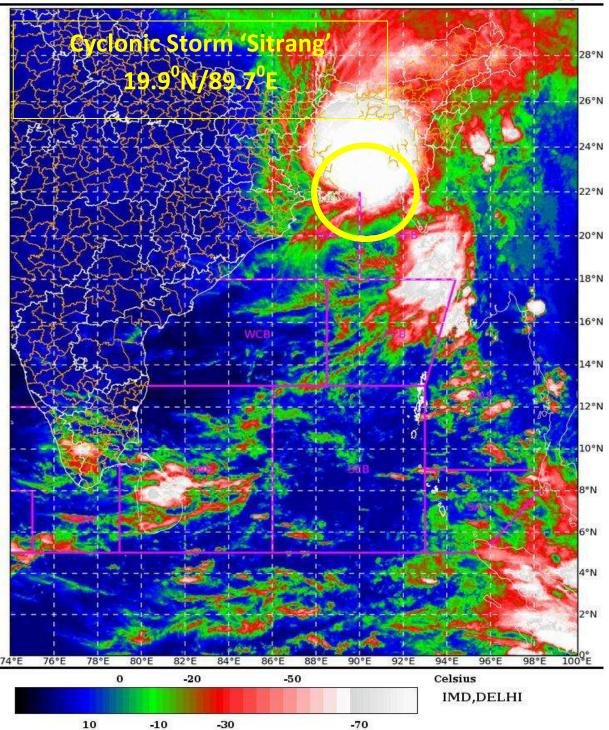
IMPACT OVER THE SEA				
MSW (knot/kmph)	Impact	Action		
28-33 (52-61)	Very rough seas	Total suspension of fishing operations		
34-49 (62-91)	High to very high seas	Total suspension of fishing operations		
E0 62 (02 447)	Vonc high coop	Total suspension of fishing enerations		

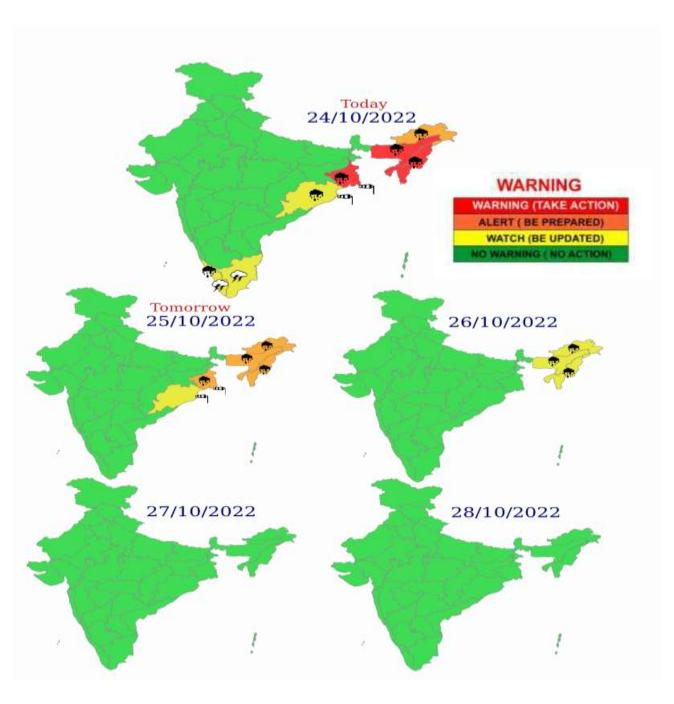
SAT : INSAT-3D IMG IMG\_TIR1\_TEMP 10.8 um

24-10-2022/(1300 to 1326) GMT 24-10-2022/(1830 to 1856) IST



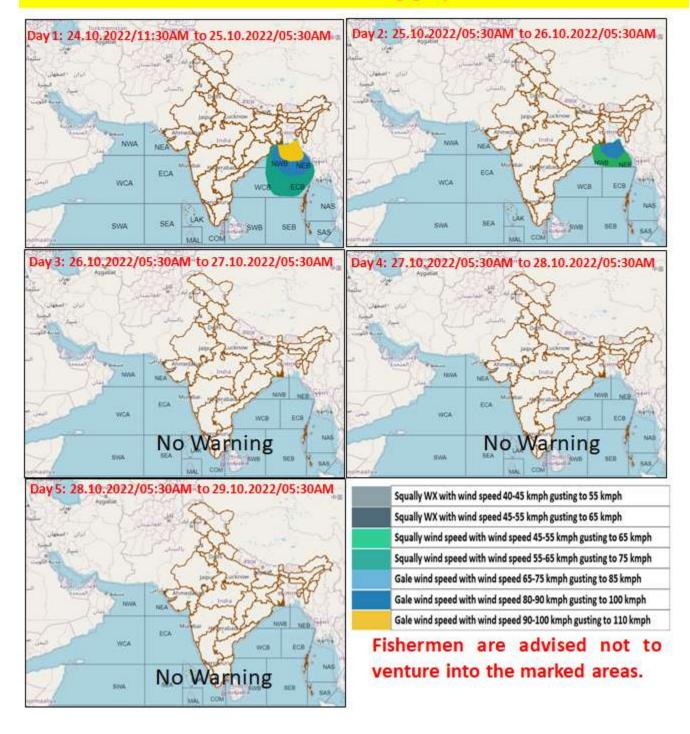
L1C Mercator

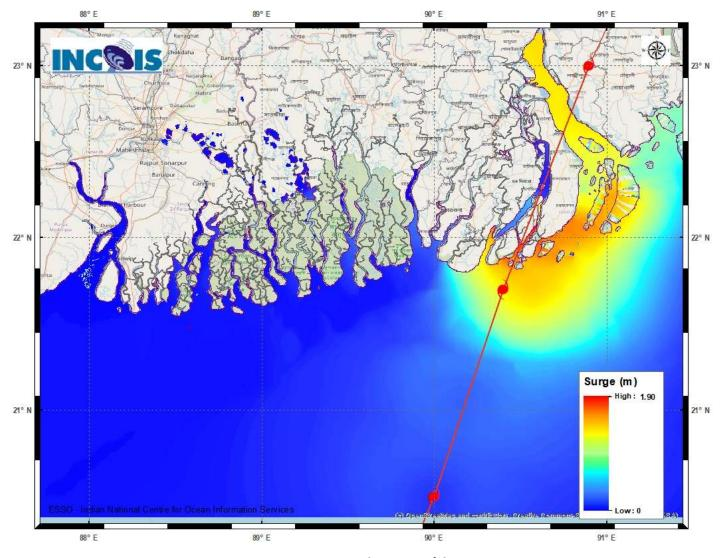






# Fishermen warning graphics





**Storm Surge Warning Graphics**